Developing a Measured Approach to Assessing Public Health Impacts in Transportation

Putting the Transportation and Health Tool to Work August 24, 2017

Today's Presentation

- Background
 - Current Health initiatives
 - DE-HEAL
 - Plan4Health
 - Delaware Greenways
 - PLUS (Preliminary Land Use Service)
 - Prioritization Process
 - Decision Lens
- Workshop
 - description, attendees and activities
- Where do we go from here?

Background

DeIDOT currently collaborates with other health based organizations and coalitions.







Vision



Delaware Coalition for Healthy Eating and Active Living



- To transform the culture of Delaware to make healthy eating and active living a priority
- Mission Statement
- Delaware HEAL supports and encourages programs, environments and resources that promote healthy eating and active living to reduce the prevalence of overweight, obesity and related

chronic diseases.

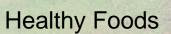
















Active Recreation

- Active Transportation
- Active Recreation
- Access to Affordable Healthy Foods



Kent County and Dover Planning Health Weeks (aka charrette) Spring and Summer of 2016



1990



Delaware Greenways focuses on Creating Outdoor Connections for Active Living and Healthy Eating through three primary initiatives: <u>Trails and Pathways</u>, <u>Byways</u> and <u>Historic Penn Farm</u>.



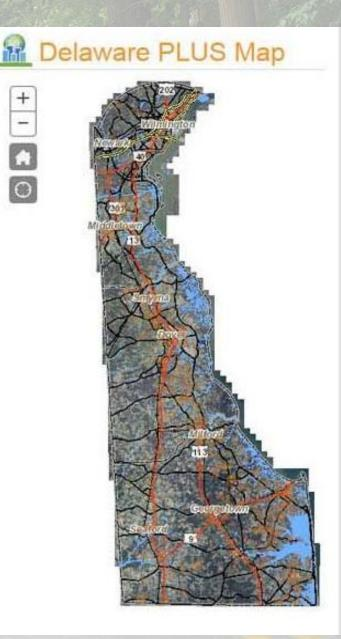






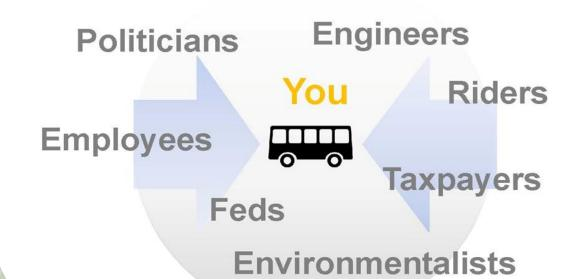
PLUS

The Preliminary Land Use Service outlined in Chapter 92 of Title 29 of the Delaware Code, Provides for state agency review of major land use change proposals prior to submission to local governments. Recently incorporated health indicators.



Decision Lens DeIDOT's prioritization process





Decision Lens

DeIDOT Prioritization process:

- was recently enhanced for greater transparency and accountability and:
 - Better aligns with Vision, Mission and Goals
 - Utilizes Decision Lens for project prioritization based on DE Code
 - Formula-based process
 - Aligns with long range transportation plan
- is seeking to develop a qualitative approach for assessing health impacts to the public

Prioritization Criteria Weighting

DelDOT Criteria

System Operating Eff... Safety

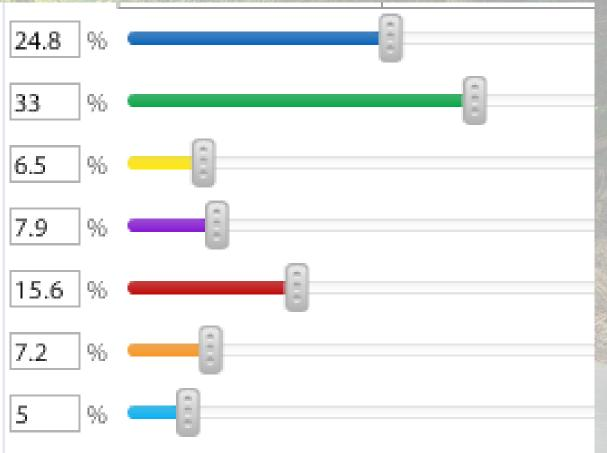
Environmental Impact/...

Revenue Generation/...

Multi-Modal Mobility/F...


Impact on the Public/...

System Preservation




The Workshop

- Who
- What



"What transportation and health linkages need to be present to support healthy communities?"



- Methods
- Implementation

Transportation and Health Tool | US Department of Transportation

Home



Transportation and Health Tool Home

Indicator Data

Indicator Profiles

Strategies

Literature and Resources

Scoring Methodology

Background

Transportation and Health Tool



Photo credit: www.pedbikeimages.org # / Laura Sandt

What is the Transportation and Health Tool?

The Transportation and Health Tool (THT) was developed by the U.S. Department of Transportation and the Centers for Disease Control and Prevention to provide easy access to data that practitioners can use to examine the health impacts of transportation systems.

The tool provides data on a set of transportation and public health indicators for each U.S. state and metropolitan area that describe how the transportation environment affects safety, active transportation, air quality, and connectivity to destinations. You can use the tool to quickly see how your state or metropolitan area compares with others in addressing key transportation and health issues. It also provides information and resources to help agencies better understand the links between transportation and health and to identify strategies to improve public health through transportation planning and policy.

How to Use the Tool

- View indicator data
- Learn more about the indicators used in the tool
- Identify strategies to improve transportation and health outcomes
- Explore information, resources, and research about the relationable between transportation and health
 Submit Feedback >

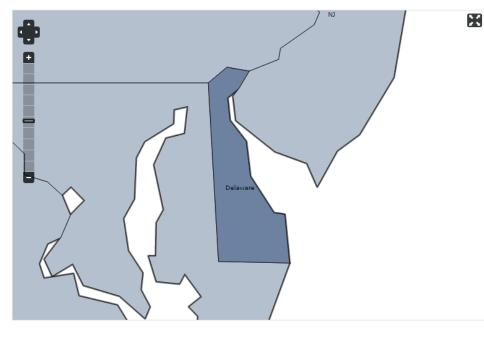
Transportation Health Tool

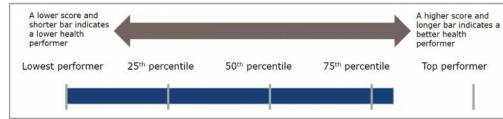
https://www.transportation.gov/transportation-health-tool[8/16/2017 9:54:51 AM]

Transportation and Health Tool | US Department of Transportation


THT Indicators-Delaware


Transportation and Health Indicators





Delaware





THT Indicators

14

Final Approved Indicators

- 1. Commute Mode Share 2. Person Miles Traveled by Mode 3. VMT per Capita 4. Public Transportation Trips per Capita \bigcirc 5. Proximity to Major Roadways 6. Land Use <u>Mix</u>
 - 7. Housing and Transportation Affordability



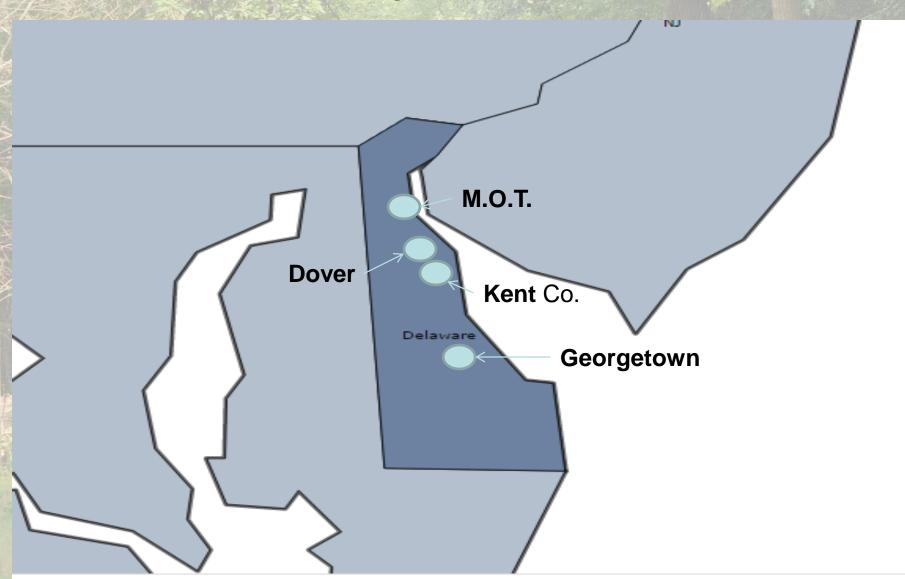
- 8. Physical Activity from Transportation
- 9. Alcohol-Impaired **Fatalities**
- 10. Road Traffic Fatalities by Mode

11. Road Traffic **Fatalities Exposure** Rate

12. Complete Streets Policies 13.Seat Belt Use 14. Use of Federal \square Funds for Bicycle and Pedestrian Efforts

0

Study Locations



THT Indicators - Georgetown

Transportation & Health Indicators in the (TH

- Commute Mode Shares
- 2. Complete Streets Policies
- 3. Alcohol-Impaired Fatalities
- 4. Proximity to Major Roadways
- 5. Housing and Transportation Affordability ••
- 6. Person Miles Traveled by Mode • • •
- 7. Physical Activity from Transportation
- 8. Road Traffic Fatalities by Mode
- 9. Public Transportation Trips per Capita
- 10. Road Traffic Fatalities Exposure Rate
- 11. Seat Belt Use
- 12. Use of Federal Funds for Bicycle and Pedestrian Efforts
- 13. Vehicle Miles Traveled per capita
- 14. Land Use Mix • •

- Transportation & Health Indicators in the (THT) Garger 1. Commute Mode Shares 2. Complete Streets Policies 3. Alcohol-Impaired Fatalities Proximity to Major Roadways Housing and Transportation Affordability 6. Person Miles Traveled by Mode (7. Physical Activity from Transportation 8. Road Traffic Fatalities by Mode 9. Public Transportation Trips per Capita 10. Road Traffic Fatalities Exposure Rate 12. Use of Federal Funds for Bicycle and Pedestrian Efforts
- 13. Vehicle Miles Traveled per capita
- 14. Land Use Mix

THT Indicators and Local Data Sources for Each Geographic Location

Dover	Kent County	Georgetown	МОТ
Person Miles Traveled by Mode State level: bike counts DE Natural Resources and Environmental Control has trail network counts DeIDOT customer survey	 Commute Mode Shares Transportation Analysis Zones DelDOT Kent Metropolitan Planning Organzation 	Proximity to Major Roadways Certificate of occupancy Building permits Demolition permits Seasonal traffic count	Commute Mode Shares and Land Use Mix • Travel demand model • DelDOT Household travel survey • Land use land cover layer • GIS Map – First Map – parcel layer • Vacant parking spaces or park n' ride spaces used
 A fousing and Transportation A ffordability State level housing needs assessment provides: affordability, income, parcel based data and building value 	 Use of Federal Funds for Bicycle and Pedestrian Efforts DelDOT data Bike Delaware Bike Coalition 	Housing and Transportation Affordability State housing study DART inventory count Sussex County Association of Realtors Unemployment Office SNAP data Medicare and Medicaid data School lunch / community eligibility	 Housing and Transportation Affordability Center for Neighborhood Technology: transport + housing costs Connectivity index
 Use of Federal Funds for Bicycle and Pedestrian Efforts Every non-interstate project adding bike lanes or sidewalks CMAQ dollars for measuring emissions reduction 	Vehicle Miles Traveled per Capita • FHWA update • DelDOT GIS maps • Plus Process	 Physical Activity from Transportation DART bus loop DART bus bike rack usage DelDOT accident data Bike/ped counts Motivate the first state Green "desert" maps Walk/bike sheds Sidewalk inventory 	 Physical Activity from Transportation Number of trips (bike/ped/transit) Pedestrian priority network analysis Strava, Inc. heat maps in conjunction with trip purpose Missing sidewalk link data Sidewalk walking areas
 State level: destination data (can set distances with sidewalk and trail info) 	 Land Use Mix Office of State Planning DE Natural Resources and Environmental Control Institute for Public Administration Kent County 		

Acronyms found in Table 1: CMAQ - Congestion Mitigation and Air Quality Improvement Program, DART - Delaware Authority for Regional Transit, DE - Delaware, DelDOT - Delaware Department of Transportation, FHWA - Federal Highway Administration, GIS - Geographic Information System, MOT- Middletown/Odessa/Townsend Area, SNAP - Supplemental Nutrition Assistance Program

Next Steps

- Including health as a subcriterion
- Going before Council on Transportation for vote









Thank you!

Ann Gravatt Planning Supervisor DelDOT, Division of Planning Ann.Gravatt@state.de.us

